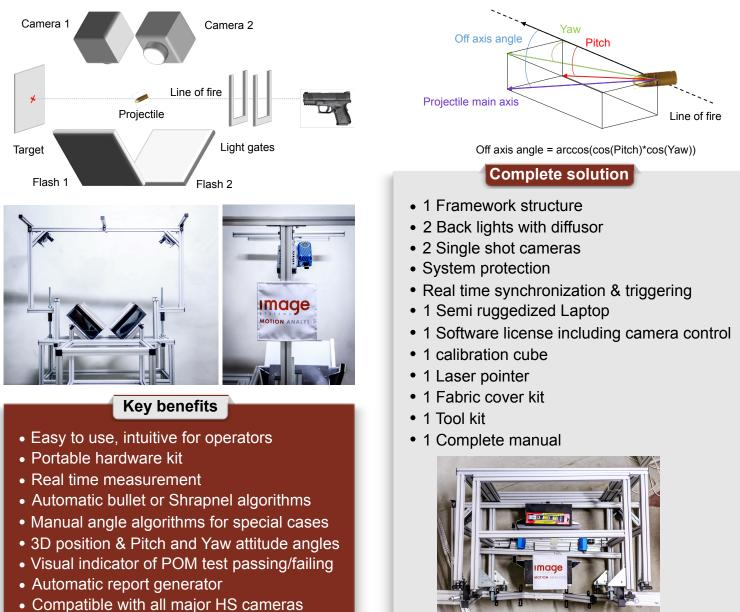


The obvious solution to projectile orientation measurement

The **Projectile Orientation Measurement** system has been specially developed to perform a **real time** measurement of the **3D position and orientation** (pitch and yaw offset angles relative to the line of fire) **of a projectile in flight**. Heart of system is a frame consisting of two calibrated cameras placed at a 90 degree angle with two opposing flashing light sources. Cameras and light flashes are simultaneously triggered by real time light gates to create and capture one shadow image for each view of the approaching bullet. The systems supports testing stems.



POM ANALYSIS SOFTWARE

nput Data										
Fest Identification:	Demonstration in 5,7 001									
Fitle:	POM	Camera Parameters - Left cam				- Optical Ce	ntro			
Fest Manager:	Thomas				Focal Length	130.00	mm	•	x = 2000	nue
Jser:	TE					10.000	μm	-	y = 2000	
late:	06/12/2016									
est Coordinate S	ystem: X (m)	Y (m)	Z (m)	Observations	Image Size: 4	008 * 2672	pixels			
alibration Survey	Point (B1): 19.5	Absolute Orientation - Left cam								
arget	20	0.04	0.05	target		mera Positi		Camera Or	ientation	
								Roll = ····		
est data location					y -			Pitch =		
est data folder lo	cation C:/Users/te.IMAGE	ESYSTEMS/Desktop/	BROCHURE/ToThom:	as	Z =			Yaw= …		
					Z =					
				as	z =		Residual = ·			
arget File						RMS R	Residual = ·			
arget File xport server		ESYSTEMS/Desktop/		as/POM_CALIBRATION/c	Camera Para	RMS R	Residual = ·		- Optical Ce	ntre
arget File xport server						RMS R meters - Ri	Residual = ·		Optical Ce x = 2000	ntre
arget File kport server address		ESYSTEMS/Desktop/		as/POM_CALIBRATION/c	Camera Para Focal Length	RMS R meters - Ri	Residual = ·			entre -
arget File kport server		ESYSTEMS/Desktop/		as/POM_CALIBRATION/c	Camera Para Focal Length	RMS R meters - Ri 130.00	tesidual = · ght cam —	· · · · · · · · · · · · · · · · · · ·	x= 2000	ntre -
arget File port server address address address address address address address address address address address address address address address address address address address address address address address address address address address address address address address address address address address address address address address address address address address address address address address address address address address address address address address address address address address address address address address address address address address address address address address address address address address address address address address address address address address address address address address address address address address address address address address address address address address address address address address address address address address address address address address address address address address address address address address address address address address address address address address address address address address address address address address address address address address address address address address address address address address address address address address address address address address address address address address address address address address address address address address address address address address address address address address address address address address address address address address address address address address address address address address address address address address address address address address address address address address address address address address address address address address address address address address address address address address address address address address address addre		ESYSTEMS/Desktop/		as/POM_CALIBRATION/c	Camera Para Focal Length	RMS R meters - Ri 130.00 10.000	Residual = · ght cam mm μm	· · · · · · · · · · · · · · · · · · ·	x= 2000	ntre -
arget File kport server address efault unit ength Unit m nit precision	C:/Users/te.IMAG	ESYSTEMS/Desktop/		ss/POM_CALIBRATION(°	Camera Para Focal Length Pixelsize Image Size: 4	RMS R meters - Ri 130.00 10.000 008 * 2672	Residual = - ght cam mm µm pixels	•	x= 2000	entre -
arget File kport server address efault unit angth Unit mit precision isplay coordinate	C/Users/te IMAG	ESYSTEMS/Desktop/		as/POM_CALIBRATION(C	Camera Para Focal Length Pixelsize Image Size: 4 Absoli	RMS R meters - Ri 130.00 10.000	Residual = - ght cam [mm] [µm] pixels tion - Right	•	x = 2000 y = 2000	entre -
arget File kport server address efault unit angth Unit mit precision isplay coordinate	C/Users/te IMAG	ESYSTEMS/Desktop/		ss/POM_CALIBRATION(°	Camera Para Focal Length Pixelsize Image Size: 4 Absoli	RMS R meters - Ri 130.00 10.000 008 * 2672 j ute Orientat	Residual = - ght cam	 cam	x = 2000 y = 2000	entre -
arget File xport server address efault unit angth Unit m nit precision isplay coordinati isplay angles wit	C/Users/te IMAG	ESYSTEMS/Desktop/		as/POM_CALIBRATION(C	Camera Para Focal Length Pixelsize Image Size: 4 Car y =	RMS R meters - Ri 130.00 10.000 008 * 2672 j ute Orientat mera Positi 	Residual = - ght cam μm μm pixels tion - Right i i	cam Camera Or Roll = Pitch =	x = 2000 y = 2000	nntre -
arget File cport server address efault unit ength Unit m int precision isplay coordinat isplay angles wit ccuracy	C/Users/te IMAG	ESYSTEMS/Desktop/		decimals.	Camera Para Focal Length Pixelsize Image Size: 4 Car y =	RMS R meters - Ri 130.00 10.000 008 * 2672 j ute Orientat mera Positi	Residual = - ght cam μm μm pixels tion - Right	cam Camera Or Roll =	x = 2000 y = 2000	nntre -
est data folder lo arget File xport server ≥ address lefault unit ength Unit m int precision hit precision lisplay coordinath isplay coordinath isplay coordinath isplay angles wit ccuracy #f-axis angle 6 recision 3	C/Users/te IMAG	ESYSTEMS/Desktop/		as/POM_CALIBRATION(C	Camera Para Focal Length Pixelsize Image Size: 4 Car y =	RMS R meters - Ri 130.00 10.000 008 * 2672 p ute Orientat mera Positi 	Residual = - ght cam μm μm pixels tion - Right	cam Camera Or Roll Pitch = Yaw =	x = 2000 y = 2000	entre –

POM Preferences

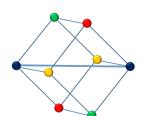
The preferences window allows the operator to enter all information related to the test description.

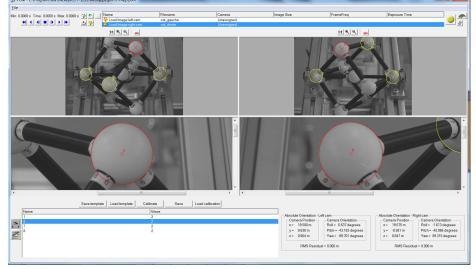
Calibration files and export directory paths can be specified for various projects.

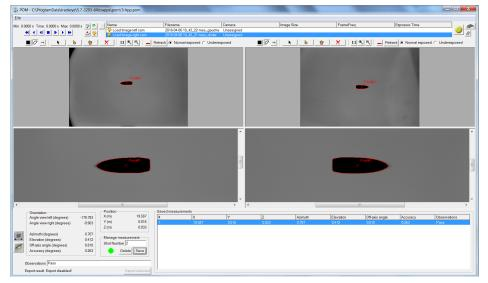
Accuracy and unit precision which define what is a successful/failed test are entered here and will be directly implemented in the header of the end result report.

POM Calibration

Images of a calibrated 3D target are used to get the 3D position and orientation of the cameras. The reference points of the target model are shown in a list. User positions each point in the calibration images. A zoom tool is available to guide in this procedure. A special tracker algorithm makes sure the centroid of each reference point is captured.







POM Measurement

Measurement images can be downloaded directly from the cameras, a server or from a directory specified in the preferences. The outline of the projectile is automatically detected in both the left and right images.

For each test round, POM measurement data is calculated and displayed. Using the settable preferences threshold values, accuracy and off axis angles are compared. A green or red light indicates if the results meet the specified requirements.

Comments to a test can be added in the observation field and before appending the measurement to the report in the form of a log file.

Learn more



